















2018-2019

Cass County Fact Book



This convenient reference book has updated information about Cass County. The facts are current for an entire year!

Atlantic News Telegraph Publication



24 HOURS A DAY

7 Days a Week!

\((712) 243-1277

1630 East 7th Str. Atlantic, IA 50022



It's easy to shop for your groceries online.

hy-vee.com



One-stop savings for hundreds of Hy-Vee deals.







Floral
M-F 8 A.M. to 6 P.M.
Sat 8 A.M. to 5 P.M.
Sun 9 A.M. to 2 P.M.



Pharmacy
M-F 8 A.M. to 7 P.M.
Sat 9 A.M. to 4 P.M.
Sun Noon to 4 P.M.



Wine & Spirits
M-Th 9 A.M. to 9 P.M.
F-Sat 9 A.M. to 10 P.M.
Sun 11 A.M. to 7 P.M.



Kithen All days 6 A.M. to 8 P.M.



Cass/Atlantic Development Corporation, located in Atlantic, Iowa, is the economic development organization representing Cass County. We engage in activities that will improve the local quality of life.

Our purpose is to develop, encourage and attract new businesses and industries to the area. Often this is done by matching businesses with buildings or land to build on. In order to accomplish this task, we work closely with the lowa Economic Development Authority, Cities, County officials, and various boards and committees.







156 Acres of Development Property





Cass/Atlantic Development Corp. 14 West 6th Street Atlantic, Iowa 50022

cadco1@metc.net

Atlantic's History and Demographics

Atlantic was founded in October 1868 by Franklin H. Whitney, B.F. Allen, John P. Cook, and others. While historians cannot agree how Atlantic got its name, local legend tells that the founding fathers estimated that the town was about halfway between the Pacific Ocean and the Atlantic Ocean, so it led them to flip a coin and, clearly, Atlantic won. The nearby Rock Island Railroad was important in deciding the actual location of the town, and to this day, the old depot sits at the north end of Chestnut Street. Today, the old depot serves as the offices of the Chamber of Commerce.

Quote from the plaque in front of the cabin:

"This 14 by 18 foot log cabin was built by John Gingery in 1863 in what was called Five Mile Grove located two miles northeast of Atlantic. John left Stark County where he had been raised and has become a school teacher. He was twenty-six years old and arrived just as Cass County was being organized. He was hired by Cass County to do their clerical work in organizing the county.

John Gingery married Mary Hyatt of Audubon County, Iowa on April 28, 1866. Ten children were born to them and all were born in this log house except the tenth and youngest child. This cabin may also have been used as the first school house in Pymosa Township until 1868 when a separate school building was erected.

Continue on pg. 5



McDermott & Son Roofing Co.

Serving SW Iowa for Over 80 Years!

Commercial & Residential Roofing Quality Roofing Since 1935

Rob Clausen, Owner

1307 SW 7th Street P. O. Box 126 Atlantic, Iowa 50022 (712) 243-2981

ASK About Our Warranties

ESTIMATES

INSURED



DURO-LAST®

SINGLE PLY FOR

COMMERCIAL BUILDINGS



www.mcdermottroofing.com | mcroof@metc.net

Phone: (712) 243-2981 Cell: 712-249-1928 (800) 883-2981 Fax: 712-243-6465







The cabin was on the Gipple farm northeast of Atlantic when the Atlantic Rotary Club became interested in preserving and restoring it as the club's Bi-Centennial project in 1976. The Rotarians and Boy Scout troop 60 dismantled the cabin and numbered each log for rebuilding purposes. The Atlantic Soroptomists furnished the cabin much as it was originally furnished. It was the hope of the Atlantic Rotary Club that this cabin would typify the early history in Cass County and in the State of lowa."

Another story told about Atlantic is the way main street was located. Someone asked Whitney where it should be placed. He marked the center at current day 6th and Chestnut and then plowed two furrows 100 feet (30 m) apart all the way up to the railroad, just north of Second Street.

Since 1929, Atlantic is noted for the Atlantic Coca-Cola Bottling Company, who bottles and distributes drinks from The Coca-Cola Company to southwestern and central lowa.

2010 CENSUS

As of the census of 2010, there were 7,112 people, 3,137 households, and 1,906 families residing in the city. The population density was 854.8 inhabitants per square mile (330.0/km2). There were 3,399 housing units at an average density of 408.5 per square mile (157.7/km2). The racial makeup of the city was 97.0% White, 0.2% African American, 0.3% Native American, 0.3% Asian, 0.5% Pacific Islander, 1.0% from other races, and 0.6% from two or more races. Hispanic or Latino of any race were 2.6% of the population.

There were 3,137 households of which 26.8% had children under the age of 18 living with them, 47.0% were married couples living together, 9.9% had a female householder with no husband

present, 3.9% had a male householder with no wife present, and 39.2% were non-families. 34.3% of all households were made up of individuals and 15.7% had someone living alone who was 65 years of age or older. The average household size was 2.21 and the average family size was 2.80.

The median age in the city was 44.3 years. 22.6% of residents were under the age of 18; 7.1% were between the ages of 18 and 24; 20.9% were from 25 to 44; 27.1% were from 45 to 64; and 22% were 65 years of age or older. The gender makeup of the city was 47.9% male and 52.1% female.

2000 CENSUS

As of the census of 2000, there were 7,257 people, 3,126 households, and 1,969 families residing in the city. The population density was 890.4 people per square mile (343.8/km²). There were 3,354 housing units at an average density of 411.5 per square mile (158.9/km²). The racial makeup of the city was 98.65% White, 0.25% African American, 0.12% Native American, 0.22% Asian, 0.06% Pacific Islander, 0.41% from other races, and 0.29% from two or more races. Hispanic or Latino of any race were 0.79% of the population.

There were 3,126 households out of which 28.5% had children under the age of 18 living with them, 51.0% were married couples living together, 8.8% had a female householder with no husband present, and 37.0% were non-families. 33.7% of all households were made up of individuals and 18.0% had someone living alone who was 65 years of age or older. The average household size was 2.22 and the average family size was 2.81.

Picture on Pg. 26





Pork Loin in Iowa





Sanitary Landfill

n April 1992, after much discussion, the Cass County Environmental Control Agency purchased the Cass County Landfill property from a private company. The purchase put the Agency in control of our county's needs.

The Cass County Environmental Control Agency is a 28E governmental entity that is made up of 2 representatives from the Cass County Board of Supervisors, 2 from the City of Atlantic and 1 from all other member cities in Cass County. The board consists of 11 members who share the responsibility in maintaining the daily operations of the landfill.

Prior to the purchase, the Agency had invested monies into the groundwater wells drilled on the property, engineering fees and other expenses related to the benefit of the Cass County public. They felt they wanted to protect their investment by controlling the future of the landfill for Cass County residents.

The Agency contracted for a short time with a private operator until employees could be hired and licensed to operate. The Cass County Engineer's office played a key role in maintaining the administrative and engineering tasks required of the landfill.

At the time of the purchase, Eastern Pottawattamie County (Hancock Transfer Station – including Hancock, Oakland and Walnut) was transferring waste into the Cass County Landfill for disposal. They chose shortly after our purchase to transfer their mate-

GRONEWOLD, BELL, KYHNN & CO. P.C.

Certified Public Accountants

1910 East 7th Street—Box 369

Atlantic, IA 50022-0369

Phone (712) 243-1800 Fax (712) 243-1265

Medicare Skilled Therapy
Electric Beds • Lift Chairs • TV's
Locking Cabinets • Refrigerators • Only bring your clothes
All included in our 10 Private Rehab to Home Rooms
Proud of our Quality Care
Come take a look at us & see the Quality Difference
• 2018 AHCA Quality Initiatives Award Winner • 2016 Governor's Award Quality Health Care
• 2015 AHCA Silver Quality Award • 2013 AHCA Quality Initiatives Award
• 2012 AHCA Bronze Award Winner

1300 E 19th St., Atlantic, IA 50022
(712) 243-3952 • careinItiatives.org

Sanitary Landfill 65928 Jackson Road Atlantic, IA 50022

(712) 243-1991

rials to another facility. This decrease in waste transferred (approximately 7000 tons) into the Cass County Landfill left a major deficiency in our operating income.



Tonnage fees were adjusted to offset the loss of revenue. Due to increased demands from the lowa Department of Natural Resources (including requirements for deposits of closure/post closure monies and implementation of recycling programs) over the early 90's, fees were once again adjusted. Also at the time of the purchase, member cities and the county were paying a per capita fee to the landfill (city and county assessments - approximately \$50,000 yearly). It was decided that the landfill needed to become self-sufficient and those per capita fees were ceased. The Cass County Landfill became totally reliant on fees charged for waste disposed. Since that time all operational funds have come from 100% user fees. There is no tax money subsidizing this operation.

Edward Jones

MAKING SENSE OF INVESTING

Judd Meneely, AAMS® Financial Advisor



1106 East 7th Street Atlantic, IA 50022 Bus. 712-243-9238 TF. 866-243-9238 Fax 877-631-6114 judd.meneely@edwardjones.com www.edwardjones.com

Atlantic Pest Control, LLC

"One Call That's All "

Residential

- Commercial

- $\bullet \ Cockroaches$
- Crickets
- Bed Bugs
- AntsFleas
- $\bullet \ Termites$
- Spiders
- Rats

• Mice

· Asian Beetles

- Spider
 Bats
- Mais
 Mosquito Control

Free Estimates 712-243-6900

315 Walnut St. - Atlantic, IA



Anita, IA

ocated in the beautiful rolling hills of southwest lowa, Anita is 3 miles south of Interstate 80, exit number 70. At the crossroads of Hwy 148 and 83, we are just an hour drive from either Omaha or Des Moines. Platted 1869 and incorporated in 1875, Anita has always been a great community, the people here abouts are committed to our community and to our quality of life. Anita lives up to its motto, We are a whale of a town."

2010 CENSUS

As of the census of 2010, there were 972 people, 427 households, and 266 families residing in the city. The population density was 571.8 inhabitants per square mile (220.8/km2). There were 488 housing units at an average density of 287.1 per square mile (110.8/km2). The racial makeup of the city was 99.5% White, 0.2% Asian, 0.1% from other races, and 0.2% from two or more races. Hispanic or Latino of any race were 0.6% of the population.

There were 427 households of which 25.3% had children under the age of 18 living with them, 46.8% were married couples living together, 11.0% had a female householder with no husband present, 4.4% had a male householder with no wife present, and 37.7% were non-families. 32.6% of all households were made up of individuals and 13.8% had someone living alone who was 65 years of age or older. The average household size was 2.19 and the average family size was 2.72.

The median age in the city was 47.4 years. 20.9% of residents were under the age of 18; 6.3% were between the ages of 18 and 24; 18.6% were from 25 to 44; 30.6% were from 45 to 64; and 23.4% were 65 years of age or older. The gender makeup of the city was 49.8% male and 50.2% female.

2000 CENSUS

As of the census of 2000, there were 1,049 people, 454 households, and 285 families residing in the city. The population density was 612.1 people per square mile (236.9/km²). There were 492 housing units at an average density of 287.1 per square mile (111.1/km²). The racial makeup of the city was 99.24% White, 0.19% Native American, 0.10% Asian, and 0.48% from two or more races. Hispanic or Latino of any race were 0.48% of the population.

There were 454 households out of which 26.4% had children under the age of 18 living with them, 51.1% were married couples living together, 9.3% had a female householder with no husband present, and 37.2% were non-families. 33.7% of all households

Member

were made up of individuals and 19.2% had someone living alone who was 65 years of age or older. The average household size was 2.21 and the average family size was 2.81.

In the city, the population was spread out with 21.5% under the age of 18, 6.9% from 18 to 24, 24.0% from 25 to 44, 22.0% from 45 to 64, and 25.5% who were 65 years of age or older. The median age was 44 years. For every 100 females, there were 92.1 males. For every 100 females age 18 and over, there were 83.3 males.

The median income for a household in the city was \$28,984, and the median income for a family was \$42,578. Males had a median income of \$28,393 versus \$20,223 for females. The per capita income for the city was \$15,672. About 5.5% of families and 8.1% of the population were below the poverty line, including 8.9% of those under age 18 and 10.5% of those age 65 or over.

CITY OFFICIALS

Council members
John Knutson
Ben Daughenbaugh
Tim Wheelock
Jeff Bohnsack
Thomas R. Harris

MAYOR

Tim Miller

CITY CLERK

Liz McCarron

More Pictures on Pg. 26







223 Chestnut, Atlantic, Iowa 712-243-3195

700 Chestnut, Atlantic, Iowa 712-243-4183



Your Community Banking Team



"Rolling Hills Bank and Trust is a homeowned bank with 13 banking locations. We offer a full range of financial services performed by professionals who seek to understand your individual and corporate needs. You can rely on Rolling Hills Bank and Trust to handle your banking needs today and in the future."

Darrell Hockenberry

Call or go online today to get started!

Cass County Locations



1307 E. 7th Street Atlantic, Iowa 50022 Phone: (712) 243-2244

701 Main Street Anita, Iowa 50020 Phone: (712) 762-3214 600 Main Street Griswold, Iowa 51535 Phone: (712) 778-2265

300 Antique City Dr. Walnut, Iowa 51577 Phone: (712) 784-2201 Fees once again in 1995 were adjusted, and after a 10 year freeze, were raised July 1, 2005.

Around the same time as the purchase of the landfill, the IDNR put into effect its waste abatement program. The DNR mandated all landfills to meet a 25% reduction goal in waste going into the landfill by 1995. This reduction was based on a base year of waste in 1988. They also mandated that all landfills reduce waste by 50% by 2000. Cass County has met the 25% reduction goals as mandated by IDNR but very few in the state met the 50% goal. Even though we continue to recycle more yearly, the formula that DNR calculates on is based on what is landfilled.

Over the years, recycling has continued to boom. More recycling boxes were added to the county-wide program for the ease of use for the public. Marketing of the recyclable goods continues to be a large part of the operations, as materials are required to be processed and baled for cost effective shipping. Most recyclables are processed and sent to facilities for recycling within the State of lowa. Some are shipped to more lucrative markets outside lowa. The revenues earned from marketing these materials are applied back to the programs for future growth.

Cass County continues to be the only landfill in the State of Iowa permitted to operate as a balefill facility.

Other positive impacts this type of landfilling has shown us:

- · Better ability to monitor wastes
- Windblown litter is almost obsolete
- Weather factors do not affect operations
- User friendly environment



N S

U R A

N C

E



Brocker, Karns & Karns

www.brockerkarns.com

804 East 7th Street Atlantic, IA 50022 104 Chestnut Street Anita, IA 50020 602 Highland Street Walnut, IA 51577

Providing Insurance for: Farm & Home

and all other lines



4138 MAIN STREET ELK HORN 712-764-5306

DANMIA@DANISHMUTUAL.COM

Did You Know?

Cass County is named in honor of Lewis Cass, a Michigan senator and an unsuccessful Democratic candidate for the presidency in 1848. The county was established within its present boundaries in 1851 and originated in 1853. Religious persecution was responsible for bringing the first people of European ancestry to Cass County. The Mormons, fleeing from Illinois, were the earliest settlers, and established a community at Indiantown in 1846.

At Indiantown, two of the three commissioners selected to locate a county seat were chosen. The site they chose was one mile (1.6 km) from Indiantown and named Lewis. Most of the people and businesses in Indian Town moved to Lewis shortly after it was laid out. In 1856, a frame courthouse was built, and eight years later a small stone building was completed for the county treasurer's office. In 1857, there was an attempt to relocate the county seat to Grove City; it was unsuccessful. On October 20, 1869, after a due canvass of the vote on the re-location of the county seat, the Board declared the city of Atlantic the county seat and ordered the county officers to that place.

In 1872, the first courthouse built in Atlantic was completed. Until it was completed county offices were held in various empty buildings. Ten years later the county built its second courthouse at Atlantic. The \$65,000 building was

destroyed by a fire in 1932. The fire started in the clock tower and gutted all of the second floor. Most of the county records and equipment were saved.

The present, fourth, courthouse was completed in 1934. While it was being built, county offices were located in the Atlantic Motors building, where an attempted robbery of the treasurer's safe took place. The robbers were interrupted and escaped, but without any money. The final cost of the fourth courthouse was \$130,000: \$65,000 came from a county bond issue, \$46,500 from insurance and the remaining was covered by a Public Works Administration federal grant. The concrete and brick building is three stories high. It was dedicated on December 26, 1934, with the main speaker being the Governor of lowa, Clyde L. Herring. The Board of Supervisors approved a new jail addition, which was dedicated in 1984.

CASS COUNTY
WELCOME HOME





Atlantic: 1407 E. 7th St. **712.243.6229**

Find more great locations at **GreatWesternBank.com**

Southwest Iowa Transit Agency **SWITA**

- Medical Trips
 Shopper Trips
 Rides to Work
 Or just about ANY
 Rides to School
 type of ride you need
- type of ride you need!



712-243-2518 800-842-8065

Open to the Public

1501 SW 7th St • Atlantic, IA 50022 www.swipco.org • swipco@swipco.org

Cumberland, IA

istory -Taken from a pamphlet found in the Cumberland City Hall Office "In 1884, the Chicago, Burlington, and Quincy Railroad bought land from John Worthington for a town to serve as the terminus of a branch from Creston. By the time the first train arrived, July 4, 1886, Cumberland was a thriving community.

There is still some disagreement on how Cumberland got its name. Since several eastern cities were named Cumberland, it's likely an early settler named the new town after his home in the east.

By 1890, Cumberland had a population of 400 people and early businesses included, grocery stores, wagon makers,

blacksmiths, drug stores, harness makers, dressmakers and milliners, hard-ware stores, furniture stores, lumber yards, banks, barber shops, a creamery, hotel, livery barns, etc. A brick plant began operation in 1897 and operated until 1914. Several buildings still stand that were made of local brick.

In 1897, a telephone line was run between Cumberland and the coal mining community of Briscoe, eight miles south. With a change of name, the telephone company continues to this day.

After the 1902 fire that destroyed most of the buildings on the east side of main street, a wooden water tower was built south of the school house and water mains were installed that served part of the City. In 1915, a larger steel water tower was Continue on pg. 11

IOWA STATE UNIVERSITY Extension and Outreach

CELEBRATING -

of Extension and Outreach in

Cass County

Since 1918, we are focused on:

- .Feeding people
- .Keeping them healthy
- Helping our communities prosper and thrive
- Turning the world over to the **next** generation in

better shape \, 🔕 than we found it 🥙🗞



BUILDING A

#STRONGIOWA

Cass County Extension (712) 243-1132 or xcass@iastate.edu www.extension.iastate.edu/cass

Cumberland Telephone Company

A Full Service Company.

(712) 774-2221

Fiber to the home







constructed and additional mains added. The present steel tower holds 75,000 gallons and was built in 1979.

In the early days a flagpole on Main Street was used to notif the citizens of expected weather.

Early street lighting was by gas. In 1915, Jim White got the first franchise for furnishing electric power to the community.

The local farmers cooperative, now called 21st Century, was organized in 1919.

In 1920, another fire burned the wooden building on the west side of Main Street, leaving three buildings standing. One of the buildings that was destroyed was the three- story Opera House where silent movies were showns and Billy Sunday and William Jennings Bryan spoke. During the heyday of Chau-tauqua, weeklong programs of entertainment and "uplift" were presented in tents at Asa Sherwin's pasture, site of the present City Park.

The City's outstanding Volunteer Fire Department was organized in 1935.

In a highly-publicized robbery of the Cumberland Savings Bank, on February 12, 1935, the robbers took \$1,050.

For many years Cumberland was served by two passenger trains daily – affectionately named the Cumberland Rose. In the 1960 s passenger trains were discontinued, but freight trains continued to haul freight to and from the City until the early 1980s.

In 1984, the City celebrated its Centennial (100 years) with a week of programs and actiivities.

In 2009 the City of Cumberland celebrated their Quasquicentennial (125 years) with a weekend long celebration including a parade around the City.

According to the 2010 Census the City of Cumberland has a

population of 262 with 116 households and 66 families. Visit the Cumberland city site: cumberlandiowa.com/

MAYOR

Virginia Coughlin

CITY CLERK

Grace Thomsen

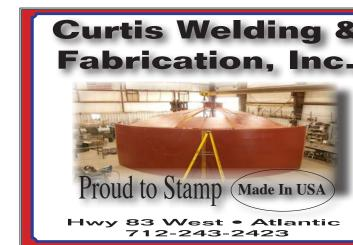
CITY COUNCIL:

Scott Becker Sandra Eversole Mike Hill Mike Martin Darrin Hardisty



Cumberland Library More Pictures on Pg. 26











Marne, IA

The town of Marne is conveniently located just three miles south of Interstate 80, established as one of the early communities after the railroad was built through lowa. Although the population is small with 100+ residents, it's rich history and it's 'Free Lots' program makes it an attractive place for people looking for small-town living.

2010 CENSUS

As of the census of 2010, there were 120 people, 52 households, and 37 families residing in the city. The population density was 210.5 inhabitants per square mile (81.3/km2). There were 64 housing units at an average density of 112.3 per square mile (43.4/km2). The racial makeup of the city was 99.2% White and 0.8% from two or more races.

There were 52 households of which 25.0% had children under the age of 18 living with them, 57.7% were married couples living together, 7.7% had a female householder with no husband present, 5.8% had a male householder with no wife present, and 28.8% were non-families. 25.0% of all households were made up of individuals and 3.8% had someone living alone who was 65 years of age or older. The average household size was 2.31 and the average family size was 2.78.

The median age in the city was 44 years. 21.7% of residents were under the age of 18; 8.4% were between the ages of 18 and 24; 22.4% were from 25 to 44; 37.4% were from 45 to 64; and 10% were 65 years of age or older. The gender makeup of the city was 48.3% male and 51.7% female.

2000 CENSUS

As of the census of 2000, there were 149 people, 62 households, and 39 families residing in the city. The population density was 259.5 people per square mile (100.9/km²). There were 68 housing units at an average density of 118.4 per square mile (46.1/km²). The racial makeup of the city was 97.32% White, 0.67% Native American, and 2.01% from two or more races.

There were 62 households out of which 32.3% had children under the age of 18 living with them, 53.2% were married couples living together, 8.1% had a female householder with no husband present, and 35.5% were non-families. 32.3% of all households were made up of individuals and 11.3% had someone living alone who was 65 years of age or older. The average household size was 2.40 and the average family size was 3.03.

In the city, the population was spread out with 25.5% under the age of 18, 8.7% from 18 to 24, 29.5% from 25 to 44, 22.1% from 45

Continue on pg. 13



1407 S.W. 7th Street
Atlantic, Iowa
712-243-4955
www.henningsenconst.com







to 64, and 14.1% who were 65 years of age or older. The median age was 37 years. For every 100 females, there were 84.0 males. For every 100 females age 18 and over, there were 98.2 males.

As of 2000 the median income for a household was \$31,875, and the median income for a family was \$36,806. Males had a median income of \$26,406 versus \$23,750 for females. The per capita income for the city was \$13,998. There were 8.1% of families and 9.8% of the population living below the poverty line, including 8.3% of under eighteens and none of those over 64.

MAYOR

Randy Baxter

FREE LOTS

Are you looking for a great place to live?

Free Lot Application and Requirements (All the Information you need is in the document below):

https://www.marneiowa.com/marne-free-lots

We currently have many lots available for you to build a home. Free Lot sizes average approximately 80 feet x 120 feet.

Marne has high speed internet, cable T.V. and phone services available from a state-of-the-art local phone company.

We are located 3 miles south of I-80, on exit 51.

Marne is just 45 minutes east of Omaha and approximately an hour west of Des Moines.

We are 6 miles northwest of Atlantic, Iowa on Highway 83. Marne is in the Atlantic Community School District.



Marne Fire Hall

IOWA

- ASS

Wyman's Carquest

Great people, Great products, Great prices!



Independently owned and operated. Proudly serving our community.

Buy online at **Carquest.com**. Pick up in-store.



405 Main St. 712-778-2224 wymanscarquest@gmail.com weblink.carquest.com

HOCKENBERRY FAMILY CARE **FUNERAL HOMES**

Funeral, Memorial & Cremation Services

We have the only on-site crematory in the surrounding area with the most innovative and imaginative funeral home with originality.

We have accomplished professionals in advanced reconstructive surgery, preservation techniques, and airbrush

Single level buildings with a kitchen and lunchroom in our Atlantic location

And as always, if you find lower costs at comparable funeral homes, please let us know.

> 1804 E. 7th St., Atlantic, Iowa 50022 712-243-4111 main office Also Anita, Adair and Audubon, Iowa

www.hockenberryfamilycare.com

Become a CAREGiver*

The job that changes lives in your community.

- No experience or medical skills necessary
- Flexible scheduling
- Training provided
- Very rewarding

Call today to find out more about this rewarding opportunity

402,292,6611



To us, it's personal.

HomeInstead.com/II0

Griswold, Iowa

riswold remains a small community of 1000+ residents, but is surrounded by rich lowa farmland and provides an affordable community to live in.

Griswold is a city in Cass County, Iowa, United States. The population was 1,036 at the 2010 census. The town was named for J. N. A. Griswold, a railroad director.

Stop by and visit us at City Hall with any questions or concerns. We are open Monday through Friday from 8:00 am to 11:45 am and 12:30 pm to 4:30 pm.

Council meetings are held the 2nd Monday of every month. Meetings begin at 6:00 p.m. and are open to the public.

Office Hours

Monday - Friday 8:00 AM - 11:45 AM

12:30 PM - 4:30 PM

712-778-2615

City Hall is inside the Community Building located at 601 2nd Street

Note: City Hall is closed half day of New Years Eve, New Years Day, Memorial Day, Independence Day, Labor Day, Veterans Day, Thanksgiving Day, half day of Christmas Eve and Christmas Day. If the holiday falls on a Saturday, it will be observed on Friday. If the holiday falls on a Sunday it will be observed on a Monday.

MAYOR **Brad Rhine**

COUNCIL MEMBERS

Julie Adams Ryan Askeland Lisa Cook Carol Preston Carmen Sorensen

Cocklin Fish Farm 67242 550th Street Griswold, Iowa 51535



Griswold Fire Station

Conveniently located two miles north of Griswold, the Cocklin Fish Farm covers eight acres of countryside complete with a small lake stocked with bullhead, crappies, bluegill, bass and catfish. Housing approximately 60 campsites, scenic walking trails, a shelter house, picnic tables, outdoor restrooms, a playground, fire pits and a sand volleyball court; it's the perfect location for a weekend getaway or even a day trip.

Season: Open year round. Water will be turned on April 1-November 1, weather permitting.

Camping: The Cocklin Fish Farm campground offers non-electric and electric hook-ups, water access, and a sanitary dump station.

Conitune on Pg. 15



Elliott • Lewis Lyman • Grant





The Leader in the Field

TOM & ROBYN SANDBOTHE **Owners**

Phone: 712-778-2223 Toll Free: 877-486-9466 Fax: 712-778-2231 1106 Main Street

Griswold, IA 51535



Firestone

sandbothefirestone.com

ELECTRONICS MEASURING - GLASS WORK - FRAME MACHINE DIRECT REPAIR WITH MANY INSURANCE COMPANIES

202 Mills St., Griswold, IA 51535

Non-electric sites are \$12.00 per night and electric sites are \$14.00 per night. All campsites are to be occupied on a first come, first serve basis. There are absolutely no reservations. To secure your spot you must park your camper, fill out a camping registration envelope, pay fees as listed and place in the depository located on the north side of the park.

Shelter: The shelter house is equipped with nine picnic tables, two fire places and has seats for approximately 70 people. To make a reservation, please contact City Hall at (712)-778-2615.

Fishing: For more information about fishing click here to visit the DNR's website.



Griswold Fish Farm



Griswold Military Memorial More Pictures on Pg. 26



We're by your side so your loved one can stay at home.

Call for a free. no-obligation appointment

1-888-287-8862

HomeInstead.com/110



520 Main Street Griswold, IA 51535 712-778-4250 ~ serendipitychicks@gmail.com

Hair Unlimited

A Paul Mitchell Salon Deb Misner. Dawn Roberts. Diane Silk. Megan Potter. Jessica DeLage.



Independent Nail Tech Sarah Brownlee



609 Main Street • Griswold, IA Hair - 712.778.2528 • Nails - 712.789.1886



New or Existing Wind, Rain, & Snow Tight Specialty Engineered Hydraulics Optional Features Include Remote Control Color Match Painting

Custom Built for your Building

Very Low Maintenance Quick Operation

Wood or Steel Construction

Walk Door Framing



57680 Lewis Rd.

Lewis, IA 51544 712-769-2415

weirichweldingplus.com



Pet Supplies Painting Supplies Plumbing Supplies Electrical Supplies Nuts & Bolts Tools

Boots & Apparel Camping Gear Lawn & Garden Wood Pellet Grills Tovs & Games And Much More



Mon - Fri: 7:30 A.M.- 5:30 P.M. Sat: 7:30 A.M.- 4:30 P.M.

Sun: 12:00 P.M.- 4:00 P.M.

(712) 243-4712 / (712) 243-1652





















Our connection to you drives everything.

We like to say "Service is our middle name." We're well aware that's the kind of statement that demands fulfillment every single day, which explains why we're constantly gearing our progress to yours.

As your needs change, we respond with improved facilities, upgraded equipment, and an up-to-date product selection.

FSC has always been a service and supply company. Notice how we put service first? Our people will listen before giving advice. A conversation with us can help you prosper. Let us know when you're ready to connect.

FSC - Where Service Is Our Middle Name!

Providing quality supplies and services at a competitive price for the economic benefit of its members and their cooperative.

Lewis, Iowa

The town of Lewis is a quiet community located on a hill top overlooking the Nishnabotna River Valley and the Lewis Cold Springs Lake. A population of 444 people enjoy a rural location with a rich historical background, surrounded by abundant agricultural endeavors and a vibrant community organization. Well-known for its National Historic Landmark, the Hitchcock House, built in 1856 by Reverend George and Mrs. Caroline Hitchcock, and used as a station during the Underground Railroad movement.

2010 CENSUS

As of the census of 2010, there were 433 people, 183 households, and 119 families residing in the city. The population density was 866.0 inhabitants per square mile (334.4/km2). There were 200 housing units at an average density of 400.0 per square mile (154.4/km2). The racial makeup of the city was 96.8% White, 1.2% Native American, 0.2% from other races, and 1.8% from two or more races. Hispanic or Latino of any race were 1.4% of the population.

There were 183 households of which 26.2% had children under the age of 18 living with them, 50.3% were married couples living together, 9.3% had a female householder with no husband present, 5.5% had a male householder with no wife present, and 35.0% were non-families. 28.4% of all households were made up of individuals and 13.1% had someone living alone who was 65 years of age or older. The average household size was 2.37 and the average family size was 2.83. The median age in the city was 45.8 years. 23.1% of residents were un-

Continue on pg. 17



der the age of 18; 6.4% were between the ages of 18 and 24; 18.1% were from 25 to 44; 37.2% were from 45 to 64; and 15.2% were 65 years of age or older. The gender makeup of the city was 50.3% male and 49.7% female.

2000 CENSUS

As of the census of 2000, there were 438 people, 190 households, and 128 families residing in the city. The population density was 876.0 people per square mile (338.2/km²). There were 196 housing units at an average density of 392.0 per square mile (151.4/km²). The racial makeup of the city was 99.32% White, 0.23% Native American, 0.23% from other races, and 0.23% from two or more races. Hispanic or Latino of any race were 0.23% of the population.

There were 190 households out of which 31.6% had children under the age of 18 living with them, 55.8% were married couples living together, 7.9% had a female householder with no husband present, and 32.6% were non-families. 31.1% of all households were made up of individuals and 19.5% had someone living alone who was 65 years of age or older. The average household size was 2.31 and the average family size was 2.85.

In the city, the population was spread out with 25.6% under the age of 18, 4.1% from 18 to 24, 24.0% from 25 to 44, 28.5% from 45 to 64, and 17.8% who were 65 years of age or older. The median age was 42 years. For every 100 females, there were 95.5 males. For every 100 females age 18 and over, there were 90.6 males.

The median income for a household in the city was \$30,114, and the median income for a family was \$36,563. Males had a median income of \$29,219 versus \$19,917 for females. The per capita income for the city was \$14,316.

More Pictures on Pg. 26







Massena, IA

Massena was named after Massena, New York when a Civil War soldier visited the area when the town was established in the late 1880s. Massena is known for their strong agriculture community, but also for the Rolling Hills Wind Farm.

2010 CENSUS

As of the census of 2010, there were 355 people, 161 households, and 97 families residing in the city. The population density

Hairstyling for Men, Women & Children
Tuesday-Friday 8:15-7 • Saturday 8:15-5
Appointments Preferred
Barber-Trained

Lonnie & Helena
Shear Design

311 Chestnut, Atlantic | 712.243.2681



Candy Counter with Bulk Chocolates, Salt Water Taffy, Jelly Bellys and much more.


* Old Fashioned Soda Pop * Popcorn * Cards * Flowers * Toys * Puzzles * Fabric and Notions * Housewares * Kitchen Items * Party Supplies * Seasonal Goods Nostalgic Toys * Office Supplies * Health and Beauty

408 Chestnut Street • Atlantic Iowa 50022 712-243-3072 M-T-W-F-S 8:30 - 5 • Thursday 8:30 - 7 Sundays 12 - 4 MASSENA FIRE DEPT

was 514.5 inhabitants per square mile (198.6/km2). There were 191 housing units at an average density of 276.8 per square mile (106.9/km2). The racial makeup of the city was 99.4% White, 0.3% African American, and 0.3% from other races.

Continue on pg. 19





Hispanic or Latino of any race were 2.8% of the population.

There were 161 households of which 24.2% had children under the age of 18 living with them, 50.3% were married couples living together, 9.3% had a female householder with no husband present, 0.6% had a male householder with no wife present, and 39.8% were nonfamilies. 34.8% of all households were made up of individuals and 17.4% had someone living

alone who was 65 years of age or older. The average household size was 2.20 and the average family size was 2.91.

The median age in the city was 44.3 years. 24.2% of residents were under the age of 18; 5.7% were between the ages of 18 and 24; 20.7% were from 25 to 44; 30.1% were from 45 to 64; and 19.4% were 65 years of age or older. The gender makeup of the city was 50.4% male and 49.6% female.

Continue on pg. 20



712-779-2227

Call us for all your communication needs!

Phone · Internet · Residential · Business

www.massenatelephone.com



Tues. - Sat.: 9 a.m. - 6 p.m. • Sunday: 1 p.m. - 4 p.m.



For all your John Deere needs. Parts, Sales, Service

> 74235 Richland Rd Massena, IA 50853 Phone (712) 779-2228 www.agrivisionequipment.com

2000 CENSUS

As of the census of 2000, there were 414 people, 182 households, and 113 families residing in the city. The population density was 595.3 people per square mile (228.4/km²). There were 193 housing units at an average density of 277.5 per square mile (106.5/km²). The racial makeup of the city was 99.76% White (413 people), and 0.24% from two or more races (1 person). Hispanic or Latino of any race were 0.24% of the population (1 person).

There were 182 households out of which 25.8% had children under the age of 18 living with them, 53.3% were married couples living together, 5.5% had a female householder with no husband present, and 37.4% were non-families. 34.1% of all households were made up of individuals and 22.0% had someone living alone who was 65 years of age or older. The average household size was 2.27 and the average family size was 2.88.

In the city, the population was spread out with 23.2% under the age of 18, 7.5% from 18 to 24, 25.8% from 25 to 44, 22.2% from 45 to 64, and 21.3% who were 65 years of age or older. The median age was 41 years. For every 100 females, there were 97.1 males. For every 100 females age 18 and over, there were 90.4 males.

The median income for a household in the city was \$30,625, and the median income for a family was \$43,173. Males had a median income of \$31,319 versus \$20,909 for females. The per capita income for the city was \$15,012. About 8.4% of families and 10.6% of the population were below the poverty line, including 11.4% of those under age 18 and 10.0% of those age 65 or over.

HISTORY

The city of Massena was platted by the Chicago, Burlington and Quincy Railroad on land purchased from A. Vredenburgh in 1883 and 1884 that included most of Section 33 of Cass County. The incorporated city was platted in 1886. The first meeting of the city council was on March 21, 1887 and a special election was held on December 10, 1887 to enlarge the corporate limits to include all of section 33. The city was platted with the name of "Smith", but the post office authorities refused the name because of another city with a similar spelling.

Lume A. Stone, an American Civil War soldier from Massena, New York, suggested Massena after his hometown, and thus the name of the township and town. Massena, New York was named after a French Marshal under Napoleon, Andre Massena.

CULTURE

The Massena Historical Society restored, maintains and gives tours of a country school house, a barber shop and a gas station. The country school house, Victoria No. 8, was brought in to town from Victoria Township. Every 3 July the local volunteer fire department sponsors a street dance on Main Street to raise money for the fire department funds. The annual Fontanelle & Massena Independence Day parade is alternated between Massena and the community of Fontanelle, Iowa. Baseball has a strong tradition in Massena. Massena's local team is the Massena Red Sox, formally the Cumberland Red Sox, which has been in existence since the 1920s.

EDUCATION

Massena was home of the Massena School District until 1959 when it reorganized with the city of Cumberland, lowa to create the C & M Community School District. In 2003 the C & M Community School District started whole grade sharing with the Anita Community School District of Anita, lowa, going under the name of CAM for Cumberland, Anita and Massena. C & M and Anita reorganized in 2010 to create the CAM Community School District. Massena is currently the home of the CAM Middle School and C & M Elementary. CAM High School is in Anita where there is also an elementary school.

CITY COUNCIL

Kevin McCunn Adam McCunn Doug Veintecher Micah Lee Jackson Bissell

MAYOR Phil Przychodzin

CITY CLERK Nichole Queck



Massena Heritage Park



Massena Restored Gas Station



Massena One Room School House

10WA

CASS COUNTY

WELCOME HOME




Aunt B's & Aunt B's Floral



Home Decor * Candles * Cards * Door County Coffee
Wine * Willow Tree Angels * Silk Flowers * Gifts
Garden Items and Flags * Windchimes * Statues
Benches * Spiritual * Fresh Floral Arrangments
Sympathy Arrangements * Weddings and Special Occasion Arrangments
Balloons * Plants * Succulents * Just too many things to list it all!

Aunt B's
410 Chestnut Street • Atlantic Iowa 50022
712-243-2980
Direct Floral 712-243-3120
M-T-W-F-S 8:30 to 5 8 • Thursday 8:30 to 7 • Sunday 12 to 4



UNIQUE SALON & SPA

512 Chestnut Street Atlantic Iowa 712.243.6626



Perms - Colors & Weaves
Wash Sets - Manicures - Pedicures
Tanning - Airbrush Tanning
Facials - Body Wraps
Waxing



712-243-4100 www.meyerandgross.com




The Strength of Teamwork... The Reputation for Results











205 Birch Atlantic, IA 50022 712-243-6765





Notable People

- Neville Brand, Griswold, IA (born Lawrence Neville Brand; August 13, 1920 – April 16, 1992) was an American television and film actor. He was also a highly decorated World War II American combat soldier.
- Jack Edwin Drake, Walnut, IA (July 29, 1934 October 11, 2015) was an American politician in the Iowa State Representative from the 21st District. A Republican, he served in the Iowa House of Representatives from 1993 until his death. Drake was born and raised near Walnut, Iowa and lived in Griswold. Drake attended the University of Iowa.
- William G. Cambridge, Atlantic, IA (December 13, 1931 -September 30, 2004) was a United States District Judge of the United States District Court for the District of Nebraska.
- Warren N. Gaer, Atlantic, IA (February 7, 1912 January 13, 1997) was an American football player and coach. He served as the head football coach at Pepperdine College—now known as Pepperdine University—from 1946 to 1948 and Drake University from 1949 to 1958, compiling a career college football record of 64-49-2.
- Richard Michael "Rick" Heiserman, Atlantic, IA (born February 22, 1973) is former Major League Baseball pitcher. Heiserman played for the St. Louis Cardinals in 1999.
- George Beckwith Hitchcock (1812–1872) was an American involved in housing slaves on their way to freedom. His house in Lewis, Iowa, now a National Historic Landmark, was part of the Underground Railroad.

Otto, Lorence & Wiederstein, P.L.L.C.

David L. Wiederstein • Mark Bosworth (dlwollaw@metc.net)

(markb@metc.net)

A General **Practice Law Firm**



Wills, Trusts, Estate Planning, **Probate, Real Estate, Taxes, Family Law,** and Criminal Law

> 520 Chestnut Street, Atlantic IA 712-243-5406

- Guy Sumner Lowman, Griswold, IA (May 1877 September 14, 1943) was an American football, basketball, and baseball coach and a player of baseball
- Lois Meredith, Atlantic, IA (June 26, 1897 January 15, 1967) was a silent film and theatre actress.
- Ethel Theresa Wead Mick, Atlantic, IA (March 9, 1881 February 21, 1957) is the founder of the Masonic girls' organization The International Order of Job's Daughters (now known as Job's Daughters International) and served as its first Supreme Guardian.
- Stuart Pratt Sherman, Anita, IA (1881–1926) was an American literary critic, educator and journalist known for his philosophical "feud" with H. L. Mencken.
- Michael Peterson, Atlantic, IA (born November 29, 1982) is a former American football tight end. He was signed by the Green Bay Packers as an undrafted free agent in 2008.





Atlantic Motor Supply

Proud to be an Atlantic business for 50+ years!







Wiota, IA

Wiota remains a small community of 100+ residents, but is surrounded by rich lowa farmland and provides an affordable community to live in.

COUNCIL MEMBERS

Jeff Lillard Charles Bechtold Lamar Spies Jim Fischer Steve R. Havens

<u>MAYOR</u>

Ford Lillard

CITY CLERK
Peter Molgaard

2010 CENSUS

As of the census of 2010, there were 116 people, 59 households, and 35 families residing in the city. The population density was 362.5 inhabitants per square mile (140.0/km2). There were 78 housing units at an average density of 243.8 per square mile (94.1/km2). The racial makeup of the city was 99.1% White and 0.9% from two or more races.

There were 59 households of which 13.6% had children under the age of 18 living with them. 45.8% were married couples living together, 5.1% had a female householder with no husband present, 8.5% had a male householder with no wife present, and 40.7% were non-families. 33.9% of all households were made up of individuals and 10.2% had someone living alone who was 65 years of age or older. The average household size was 1.97 and the average family size was 2.37.

The median age in the city was 50 years. 12.1% of residents were under the age of 18; 5.9%

Continue on pg. 25

ATLANTIC AREA

CHAMBER OF COMMERCE

The Chamber of Commerce exists today for the same reason it was founded, "Together more can be achieved."

Since 1941, the
Chamber has worked to
conquer economic
development and
quality of life issues in
the community with the
support of around 300
members and growing.

- Business Based
- Networking
- Listings
- Education
- Sponsorships
- Joint Promotions
- Community Minded
- Volunteering
- Events
- Ambassadors
- Tourism
- Development



Chamber of Commerce

Business based. Community minded.

Stop by the Visitors Center, located in the historic Rock Island Depot, built in 1898.

102 Chestnut St
Atlantic, IA 50022
Phone: (712) 243-3017
Fax: (712) 243-4404
chamber@atlanticiowa.com
atlanticiowa.com

were between the ages of 18 and 24; 17.2% were from 25 to 44; 40.6% were from 45 to 64; and 24.1% were 65 years of age or older. The gender makeup of the city was 57.8% male and 42.2% female.

2000 CENSUS

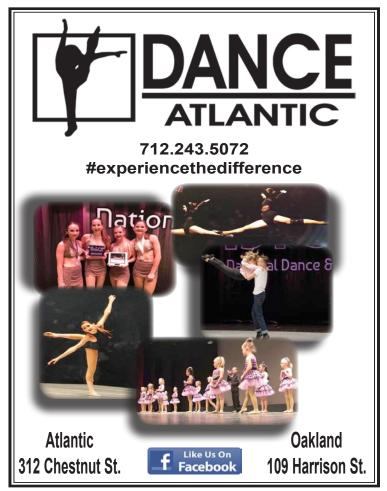
As of the census of 2000, there were 149 people, 67 households, and 44 families residing in the city. The population density was 469.6 people per square mile (179.8/km²). There were 80 housing units at an average density of 252.1 per square mile (96.5/km²). The racial makeup of the city was 100.00% White.

There were 67 households out of which 29.9% had children under the age of 18 living with them, 47.8% were married couples living together, 9.0% had a female householder with no husband present, and 34.3% were non-families. 26.9% of all households were made up of individuals and 11.9% had someone living alone who was 65 years of age or older. The average household size was 2.22 and the average family size was 2.59.



Wiota Fire Department More Pictures on Pg. 26








Atlantic

















From heavy-duty power tools to

EVERY TOOL FOR EVERY JOB



hammers and hardware.

We have all the nuts and bolts of your next project.

ANITA SUPPLY CENTER



309 TRUMAN RD. | ANITA, IA 50020

712-762-3321 anitasupply@gmail.com



Even the littlest patients know they are in good hands here.





At Cass County Health System, our vision is to be the best rural hospital in the country for patients to receive care, employees to work, and physicians to practice.

We are proud to be one of the country's Top 100 Critical Access Hospitals and a Top Workplaces recipient for three years running.

The awards are great, but what really makes us proud is the reason why we received them — our amazing staff.

Come see us at Cass County Health System, where we are Neighbors Caring for Neighbors.









(712) 243-3250 1501 East 10th Street | Atlantic, Iowa | 50022





